


# Journey Through the James River

## Watershed




### **Coloring Book**

#### What is a Watershed?

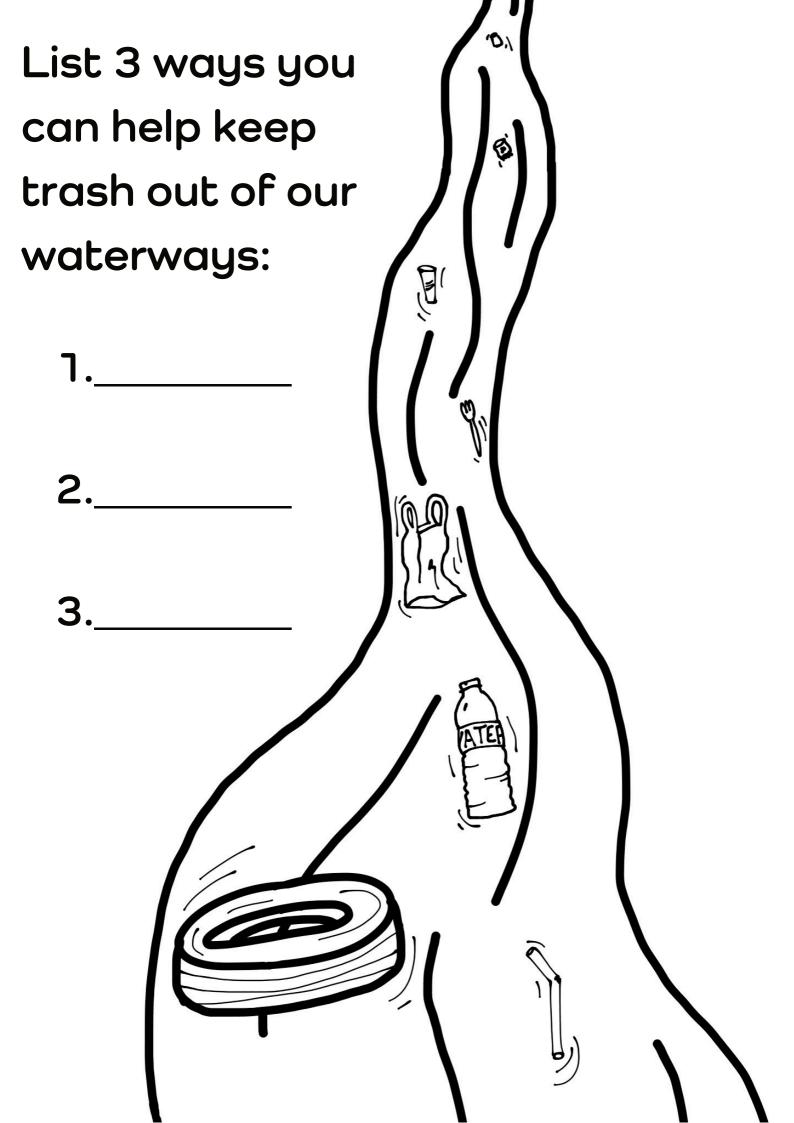
A watershed is an area of land where all the water drains to the same location, such as a river or a lake.

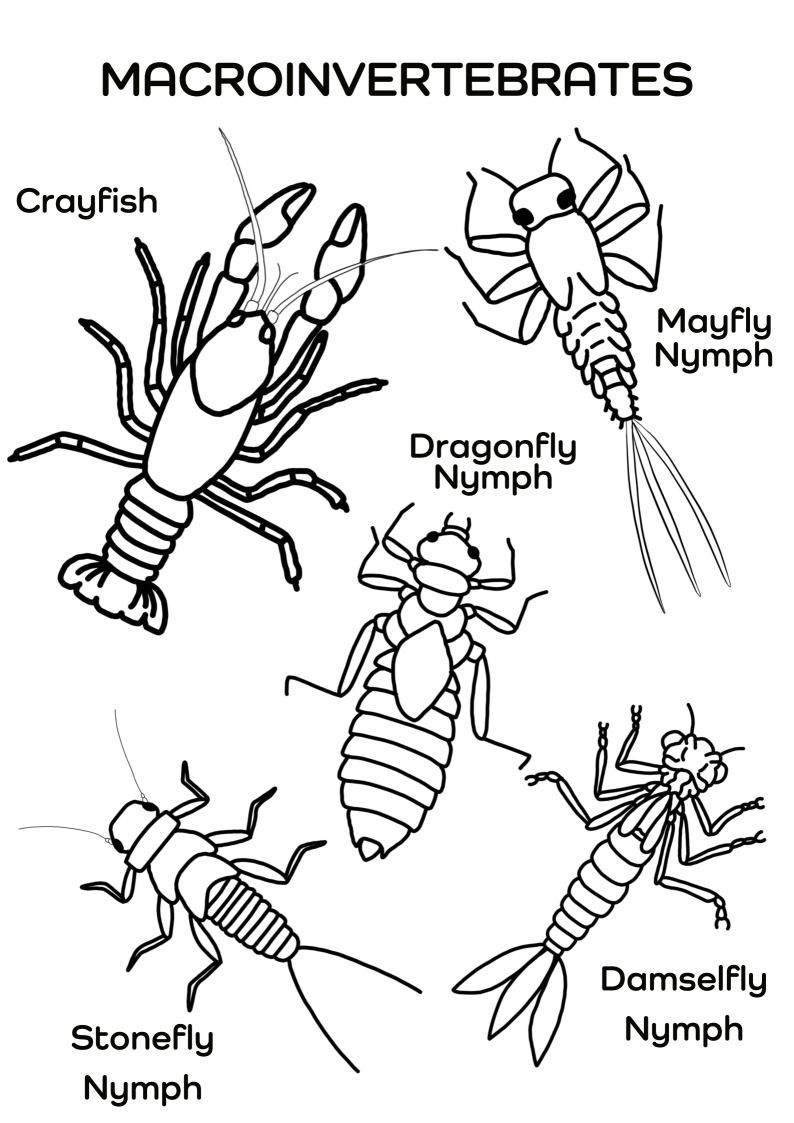


#### JAMES RIVER WATERSHED

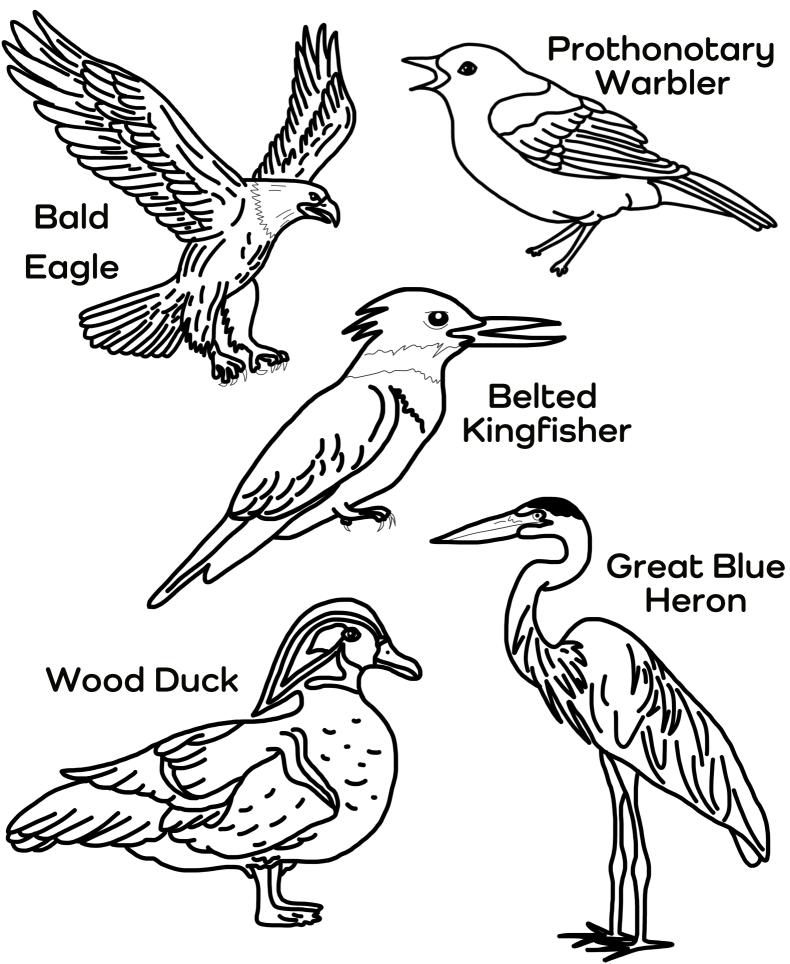


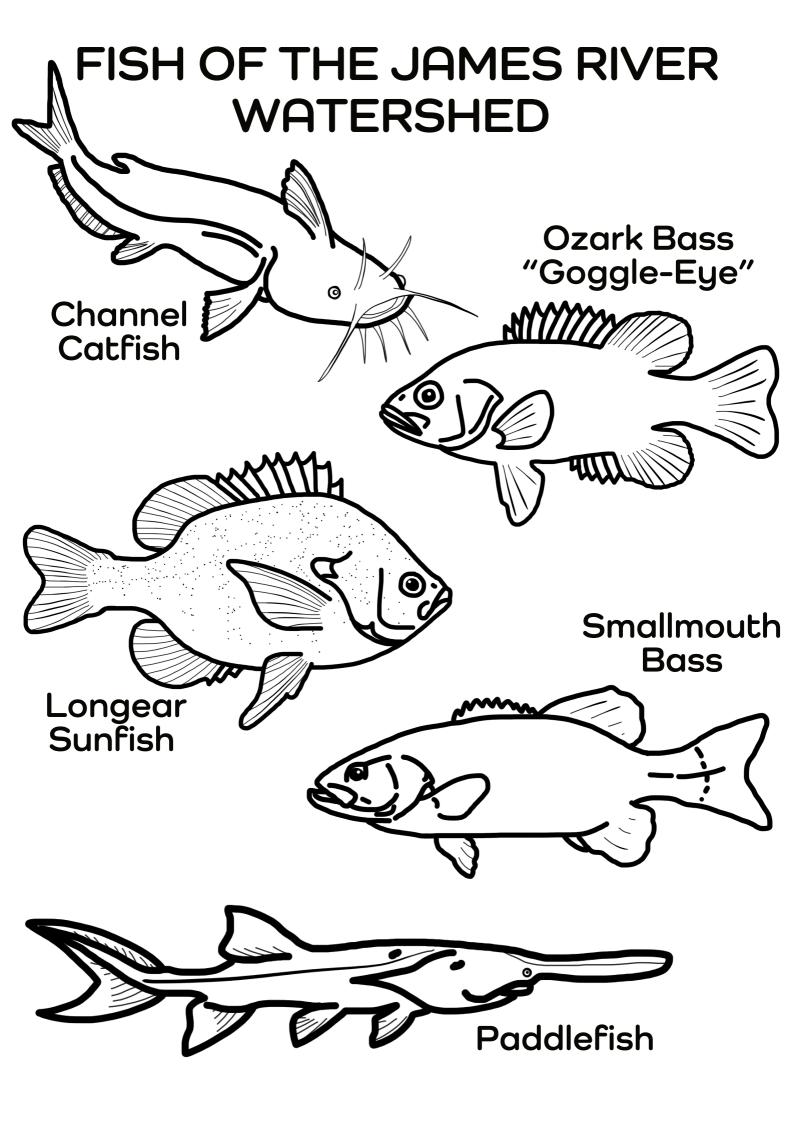
The James River watershed is located in southwest Missouri, covering land in eight different counties. The watershed includes the James River, Flat Creek, Wilson's Creek, Finely River, and Crane Creek. What reservoir does the James River flow into?





#### BIRDS OF THE JAMES RIVER WATERSHED







The James River Basin Partnership is a grassroots, not-for-profit, 501(c)(3) organization working to improve and protect the water quality of the springs, streams, rivers, and lakes in the James River watershed which consists of almost a million acres of land in portions of eight counties.

#### Learn more at

www.JamesRiverBasin.com



#### CREATED BY BEKAH DAVIS



This material is based upon work supported by AmeriCorps under Grant No. 19VSWM0006.